

THE KANSAS DEPARTMENT OF AGRICULTURE

Division of Water Resources Report to the House Committee on Water

AUGUST 22, 2023

Current Topics

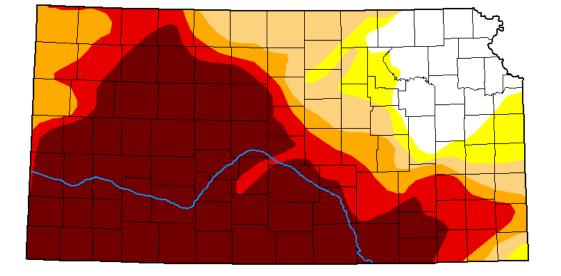
- Drought and Minimum Desirable Streamflow (MDS)
- 2022 Overpumping Penalties
- Pending Applications
- Arkansas River and Republican River Compact Updates
- Water Structures
- Hays R9 Transfer
 - Kansas Supreme Court
 - Water Transfer Panel
- Rattlesnake Creek/Quivira

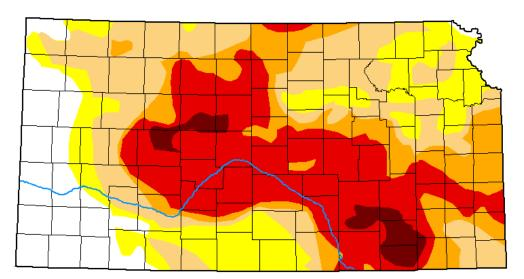




April 25, 2023





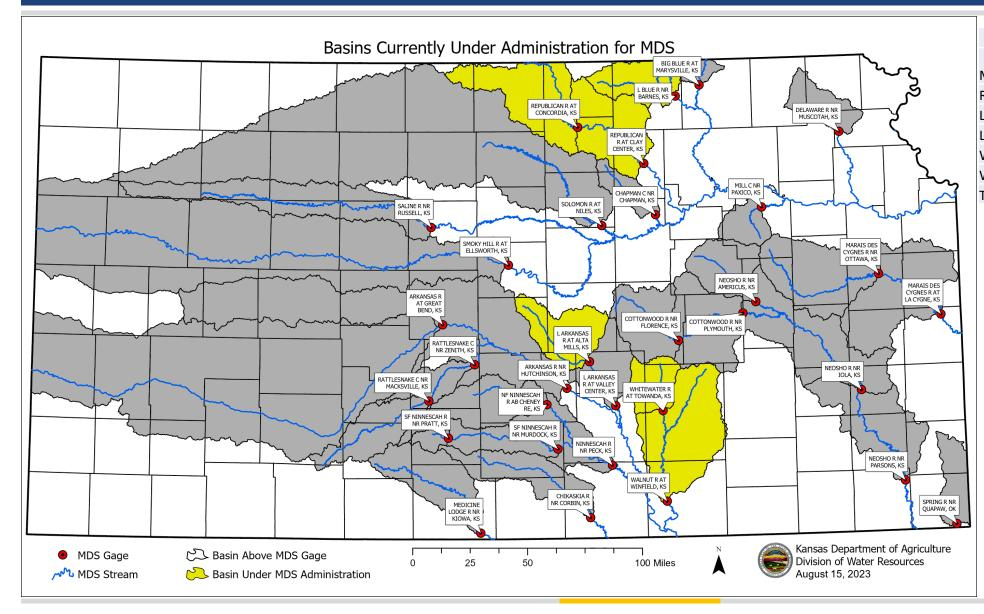


F

EAT



3



Current MDS Administration		
	Files	
MDS Stream	Administered	
Republican River	245	
Little Blue River	23	
Little Arkansas River	26	
Whitewater River	11	
Walnut River	55	
Total	360	



Overpumping — Using more water than authorized by a water right during a given year.

Penalty Category	Severity Level A < 24 Hours Over	Severity Level B 24-72 Hours Over	Severity Level C > 72 Hours Over
1 (no prior offense)	Written notice of noncompliance	\$1,000/day and reduction of 2 times over pumped	\$1,000/day and reduction of 3 times over pumped
2 (1 prior offense)	\$1,000/day and reduction of 2 times over pumped	\$1,000/day and one-year suspension	\$1,000/day and three- year suspension
3 (2 prior offenses)	\$1,000/day and one-year suspension	\$1,000/day and three- year suspension	\$1,000/day and four-year suspension
4 (>2 prior offenses)	\$1,000/day and three-year suspension	\$1,000/day and four-year suspension	\$1,000/day and five-year suspension

2021 water use year

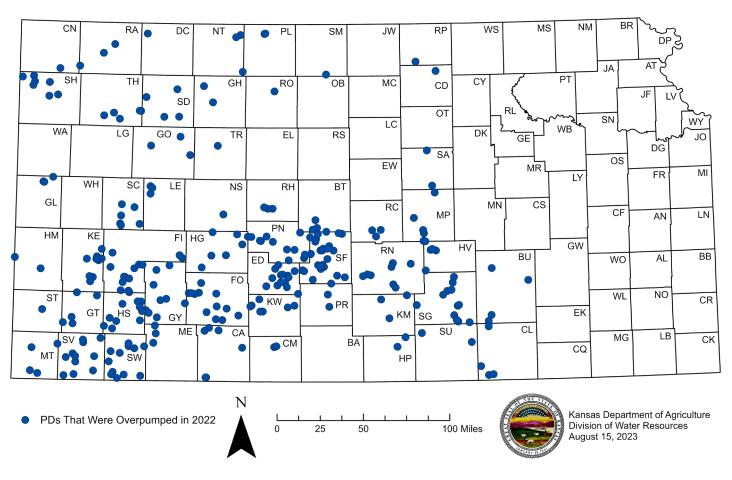
- 147 Overpump penalty orders issued
- 2,720 acre-feet over authorized total
- \$463,750 fines collected

2022 water use year

- 273 Overpump penalty orders issued
- 6,378 acre-feet over authorized total
- \$479,000 fines collected (so far)

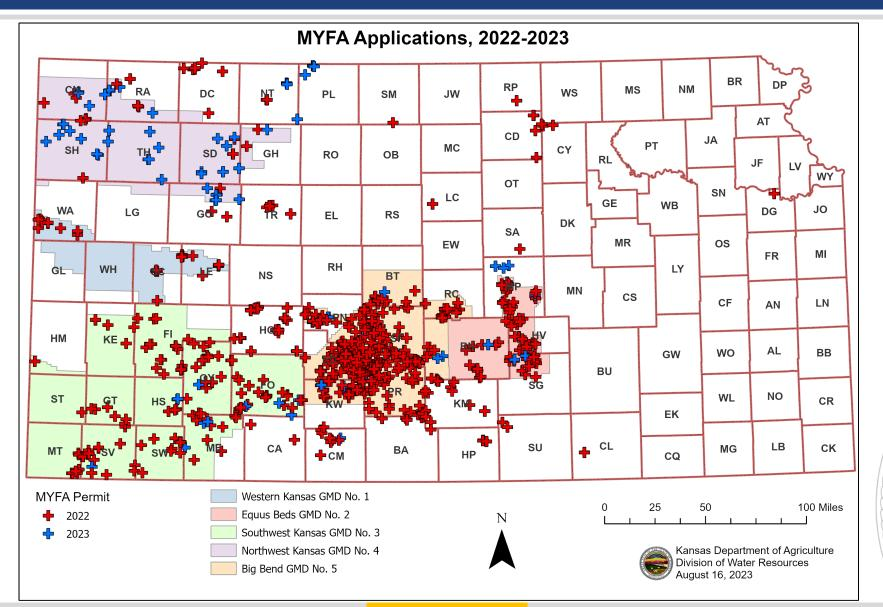


5

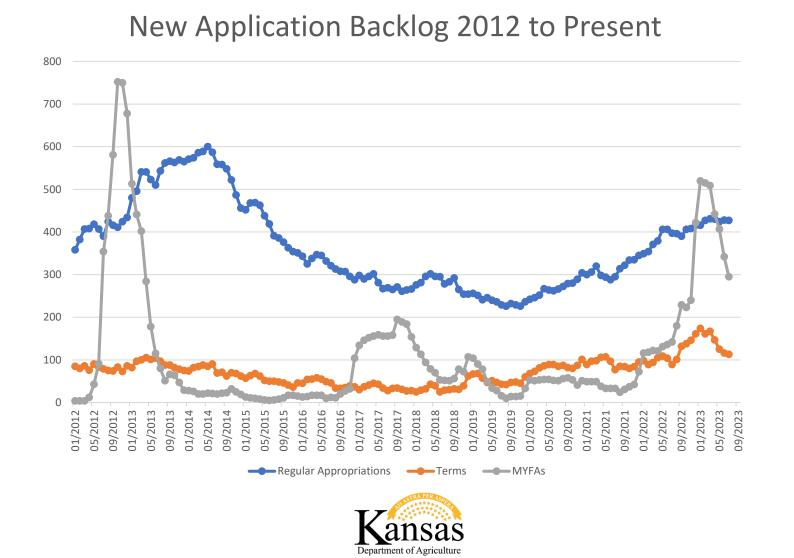


Overpumped Points of Diversion (PDs) 2022





LEAT OF THI OF T





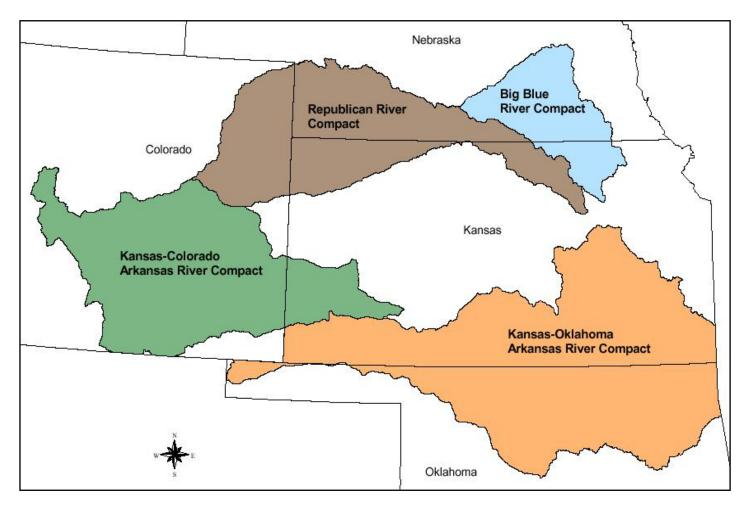
Pending Water Appropriation Applications

- New Applications
 - Reduction in total number from 1,110 to 835 applications (Since Jan. 1)
 - 427 Regular New Applications (12-month turnaround)
 - 113 Term Permit Applications
 - 295 Multi-Year Flex Accounts (MYFA 60% of 2022 applications processed)
- Change Applications
 - 175 Change Applications (Up to 6-month turnaround)
- Efforts to Reduce Processing Time
 - Overtime / Accenture Process Review / Implementing Enhancement





Interstate Water Compacts



- Compliance with all compacts and historically good relationships with our neighboring states.
- Meeting regularly with Colorado and Nebraska on Republican River compact issues.
- Working with Colorado on Arkansas River water quality.

Dam Safety

- 6,736 National Inventory of Dams – January 2023
- 2,596 state regulated dams
- 332 high hazard dams
- 184 significant hazard dams







Water Structures Applications Approved FY 2023

- New Dam Permits Issued 12
 - 28 Pending Applications
 - 4-to-5-month turnaround
- Dam Determinations 76 (Mainly Class A Exempt.)
- Dam Safety Inspections:
 - HHPD 91 required; 63 received; 1 approved
 - SHPD 36 required; 15 received; 1 approved
 - Focus was on older Dam Safety Inspection Reports





Dam Safety Program Evaluation – Funded by 2022 legislature


- Independent reviews by Alfred Benesch & Company/WSP, Sustainable Environmental Consultants, Association of State Dam Safety Officials.
- Looked at Dam Permitting and Approval Process, Dam Inspection Process, Procedures for Evaluation of Risk, Compliance and Enforcement, Watershed District Act, Programmatic Challenges and Opportunities, Staffing and Funding.



Water Structures Applications Approved FY 2023

Stream obstructions, channel changes, floodplain fills, levees, dredging

- KDOT 67 total (27 General Permit)
- Local 36 total (8 GP)
- Other 354 total (34 GP)
 - 50 Pending Applications
 - Processing time 33.4 days; GP 8.6 days





USACE Levee Safety Program

- Authorized in 2007.
- Very similar to the dam safety program.
- State assistance grants.
- Will need to modify statutes/regs to add metrics (e.g., inspections, condition assessments, Emergency Action Plans and Population at Risk).





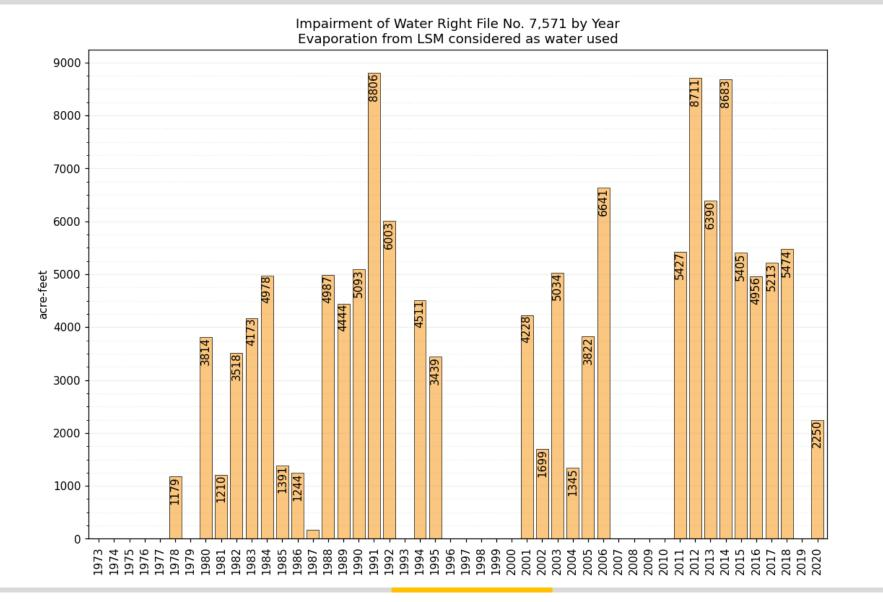
Summary of the Rattlesnake Creek Issue

- The U.S. Fish and Wildlife Service owns a 1957 surface water right from Rattlesnake Creek to serve the Quivira National Wildlife Refuge.
- The streamflow in Rattlesnake Creek is being depleted by upstream junior groundwater pumping.
- The USFWS senior right was determined to be impaired in 2016.
- On February 10, 2023, the USFWS filed a request to secure water for their senior water right.
- DWR has recently completed a supplement to the 2016 Final Impairment Report, allowing 30 days for stakeholder comment.

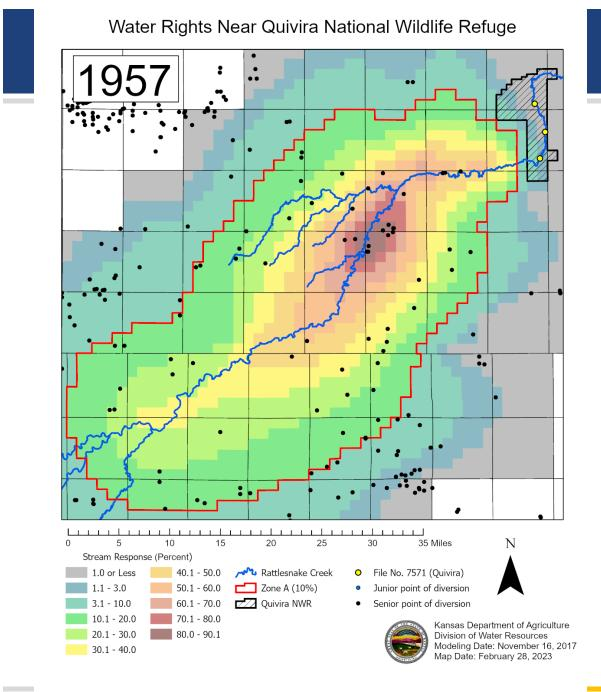




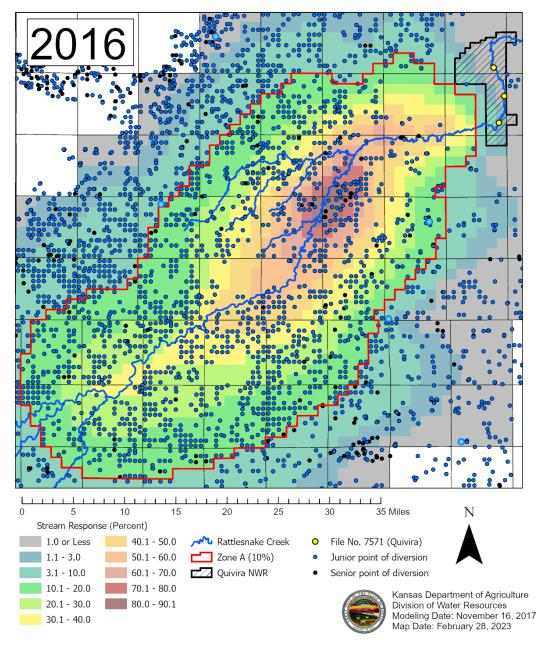
Extent Quivira Water Right Has Been Impaired







Water Rights Near Quivira National Wildlife Refuge



Progress on House Bill 2279

- Requires the board of each GMD to identify all priority areas of concern within each GMD board's district and to set reasonable boundaries for those areas using data from the Kansas Geological Survey or other source approved by the Chief Engineer, by July 1, 2024.
- Requires each GMD board to submit a report to the Chief Engineer after the priority areas of concern are identified that details:
 - The priority areas of concern.
 - The nature of such concerns.
 - How the areas were identified and developed.





THANK YOU

EARL LEWIS

Chief Engineer Earl.Lewis@ks.gov

Kansas Department of Agriculture – Division of Water Resources agriculture.ks.gov/DWR

August 22, 2023

